
1. Rainwater harvesting:



oogle

Hyderabad, Telangana, India PRIMARY BLOCK, Bharatiya Vidya Bhavan's Atmakuri Rama Rao School, Masthan Nagar, CBI Colony, Jubilee Hills, Hyderabad, Telangana 500033, India Lat 17.433042°

Long 78.396413°

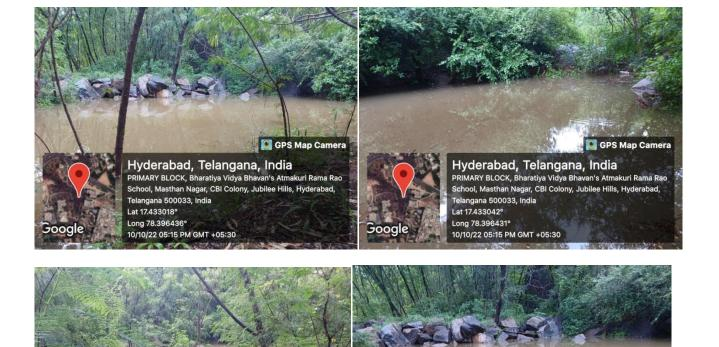
10/10/22 05:15 PM GMT +05:30

💽 GPS Map Camera

Google

💽 GPS Map Camera Hyderabad, Telangana, India 2,95/7/80, Rd Number 46, Silent Valley hills, Jubilee Hills, Hyderabad, Telangana 500033, India Lat 17.43097° Long 78.39571°

10/10/22 05:22 PM GMT +05:30



GPS Map Camera

Hyderabad, Telangana, India

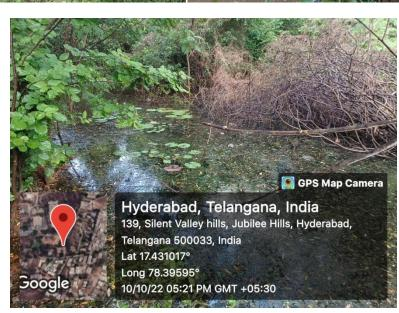
Telangana 500033, India Lat 17.432948°

10/10/22 05:13 PM GMT +05:30

Long 78.396508°

Google

PRIMARY BLOCK, Bharatiya Vidya Bhavan's Atmakuri Rama Rao School, Masthan Nagar, CBI Colony, Jubilee Hills, Hyderabad,



Google

Authorized Signatory Director, CIQA Dr. B.R. Ambedkar Open University Hyderabad - 500033

🛐 GPS Map Camera

Hyderabad, Telangana, India PRIMARY BLOCK, Bharatiya Vidya Bhavan's Atmakuri Rama Rao School, Masthan Nagar, CBI Colony, Jubilee Hills, Hyderabad,

Telangana 500033, India Lat 17.433042°

10/10/22 05:15 PM GMT +05:30

Long 78.396397°

2. Borewell/Open well recharge:

Google

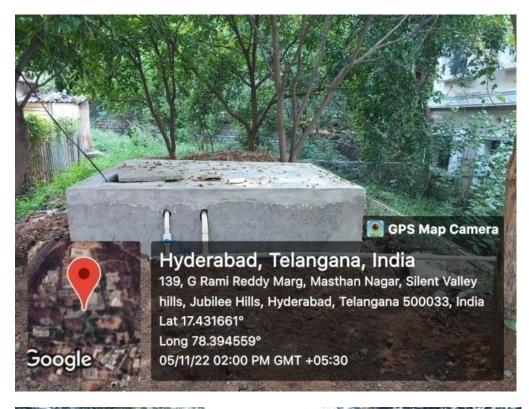


👰 GPS Map Camera

Hyderabad, Telangana, India C9JW+5FG, Silent Valley hills, Jubilee Hills, Hyderabad, Telangana 500033, India Lat 17.430608° Long 78.396075° 22/12/22 02:14 PM GMT +05:30



3. Construction of Tanks and Bunds:





4. Water distribution system in the campus:



